

PROPOSED HIGHWAY LANDSCAPE DEVELOPMENT PROJECT



	T.I.P. #	STATE PROJECT W.B.S. #	SHEET #	SHEET # TOTAL
-	U-3804		L1	7
-	FED. PROJ. #	DESCRIPTION		DIVISION
	-	Planting		5

City or Town Line.

(By Others)

(By Contract)

Property Line . Easement Line... Slope Stake Line.

Exist. Road . Prop. Road. Guardrail. Survey Line.

Exist. Right of Way Line Marker Prop. Right of Way Line Marker

Prop Right of Way Line Marker

Exist. Control of Access Line Prop. Control of Access Line

Exist. Fence.
Prop. Woven Wire Fence. Prop. Chain Link Fence.

Denotes Line Equality. Bridge. . . . Railroad. Woods.

Prop. Telephone Pole. . . Exist. Power Pole. . . . Prop. Power Pole.

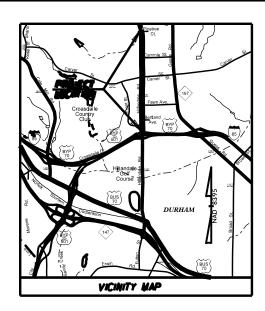
Sanitary Sewer Line. Water Line Picnic Shelter

Regeneration

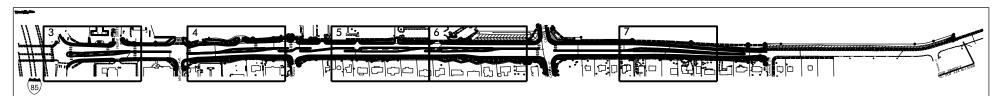
L 3-7 ... PLANTING PLANS

CONVENTIONAL SYMBOLS





Plan Sheet Key



Summary of Quantities

Summary of Quantities: Hillandale Road Median, Durham											
Des	Sec	Qty.	Unit	Key	Botanical Name	Common Name	Size	Caliper	Furnish	A.S.N.S.	Remarks
L	1670	2233	EA	HA	Hemerocallis 'Buttered Popcorn'	Buttered Popcorn Daylily			2-3 fan min. BR	12.2.5	30"' o.c.
L	1670	674	EA	MC	Muhlenbergia capillaris	Pink Muhlyl Grass			32/flat.	12.4	36''' o.c.
L	1670	32	EA	LT	Lagerstroemia 'Tonto'	Tonto Crape Myrtle	6-8'		B&B	1.3.2.1	22.5' o.c.
L	1670	1363	EA	LM	Liriope muscari 'Big Blue'	Big Blue Liriope			SP 4	12.5	24" oc.
2729	1670	290	EA	CY	Mulch for Planting						
2731	1670	18	EA	M/G	Water for Planting						
2732	1670	2690	EA	SY	Pre-emergent Herbicide Treatment						



PREPARED BY: DW DATE: 10/1/12

INDEX OF L SHEETS:

... PLANTING DETAILS

... TITLE, DESCRIPTION, LOCATION

DATE	DESCRIPTION
	_

REVISIONS



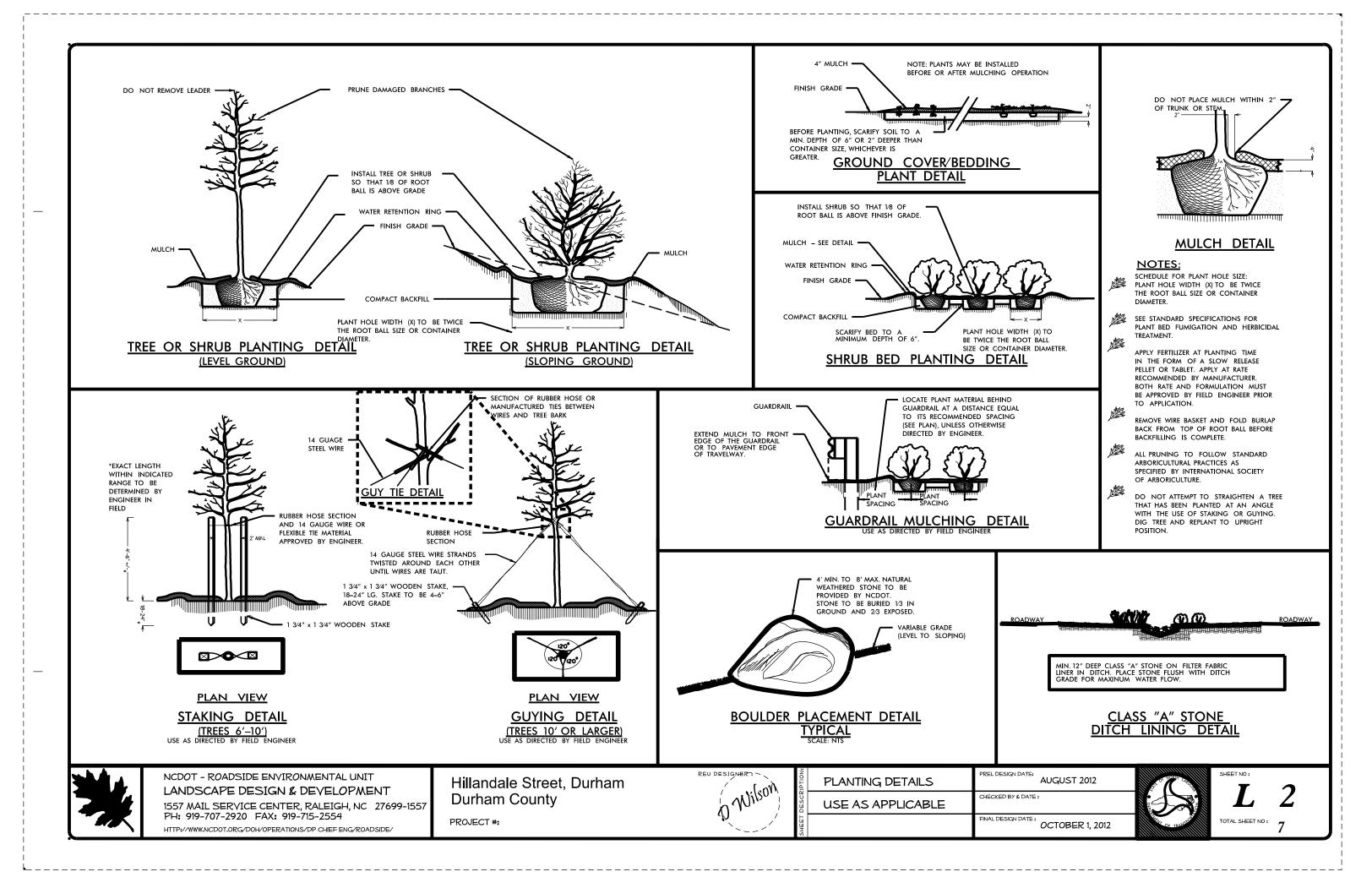
STATE OF NORTH CAROLINA DEPARTMENT OF TRANSPORTATION LOCATION: Hillandale Road Median North of I-85

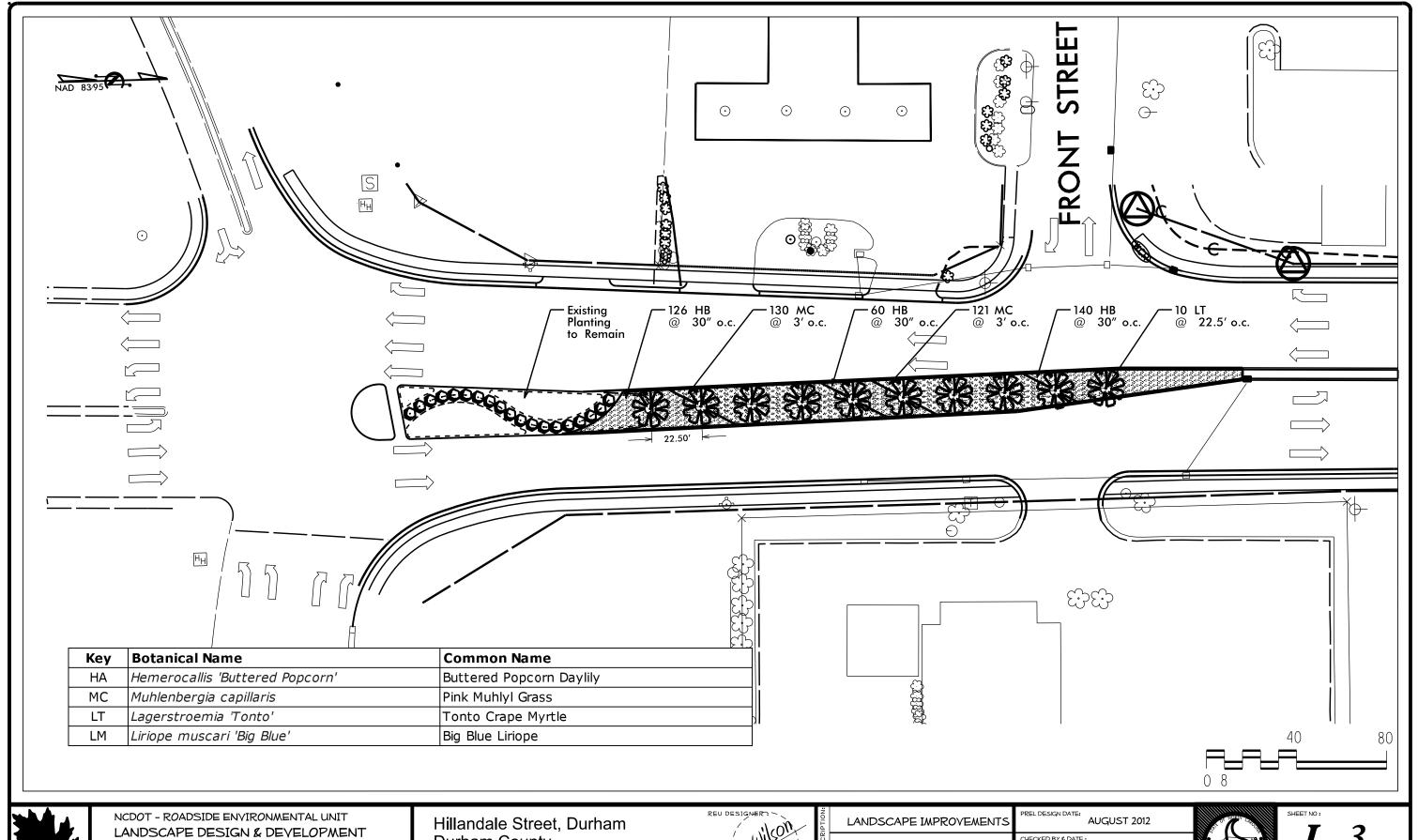
Landscape Planting TYPE of WORK:

Durham County COUNTY:

2004 American Standard for Nursery Stock 2012 NCDOT STANDARD SPECIFICATIONS

> NCDOT- ROADSIDE ENVIRONMENTAL UNIT LANDSCAPE DESIGN & DEVELOPMENT SECTION 1557 MAIL SERVICE CENTER RALEIGH NC 27699







1557 MAIL SERVICE CENTER, RALEIGH, NC 27699-1557 PH: 919-707-2920 FAX: 919-715-2554

HTTP://www.NCDOT.ORG/DOH/OPERATIONS/DP CHIEF ENG/ROADSIDE/

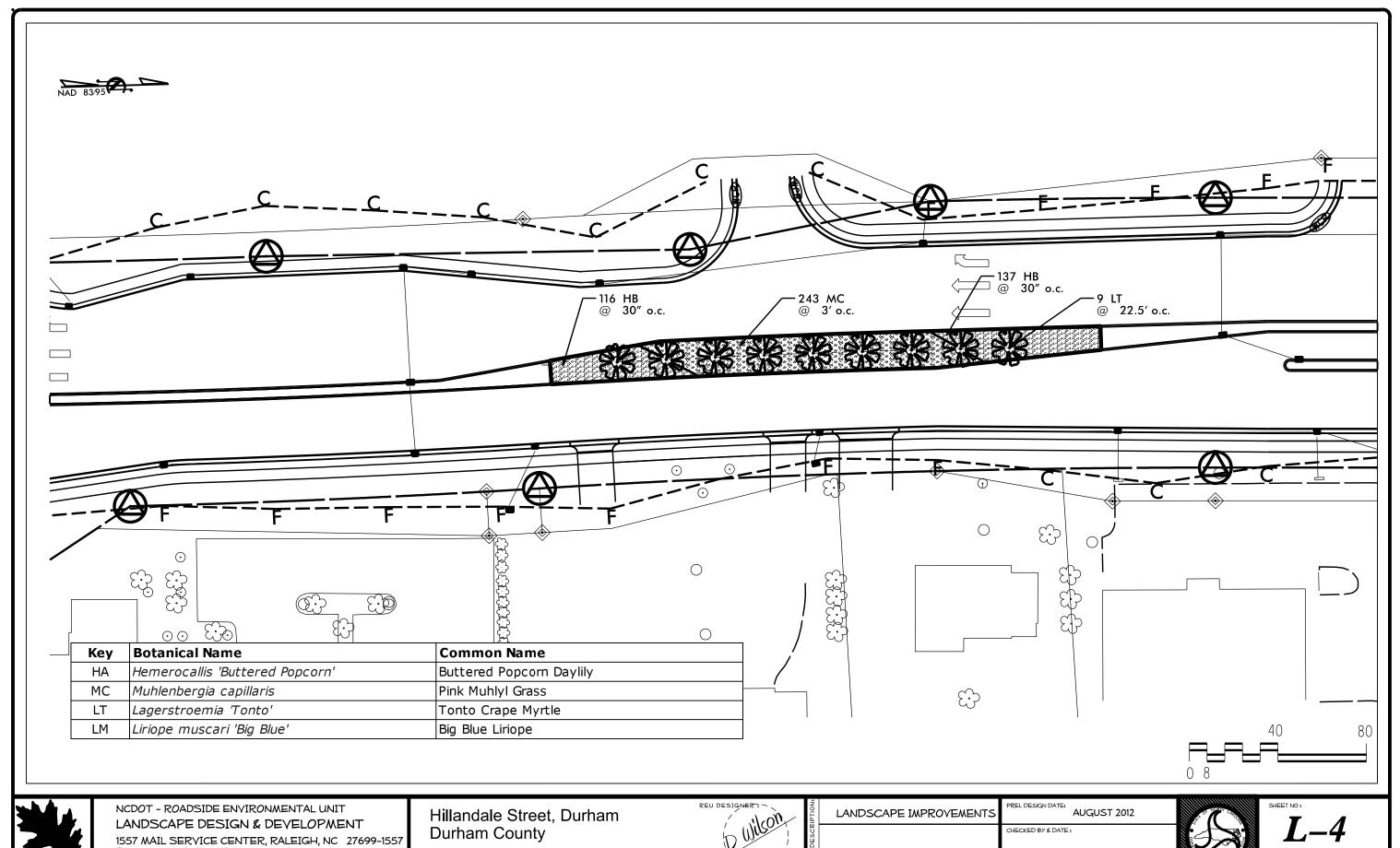
Durham County

PROJECT #:



LANDSCAPE IMPROVEMENTS	PREL DESIGN DATE: AUGUST 2012
	CHECKED BY & DATE:
	FINAL DESIGN DATE:







1557 MAIL SERVICE CENTER, RALEIGH, NC 27699-1557 PH: 919-707-2920 FAX: 919-715-2554

HTTP://WWW.NCDOT.ORG/DOH/OPERATIONS/DP CHIEF ENG/ROADSIDE/

PROJECT #:



LANDSCAPE IMPROVEMENTS	PREL DESIGN DATE: AUGUST 2012
	CHECKED BY & DATE:
	FINAL DESIGN DATE: OCTOBER 1, 2012



